Wicklow Civil Defence

Operation of Drones and UAV's

4th November 2020



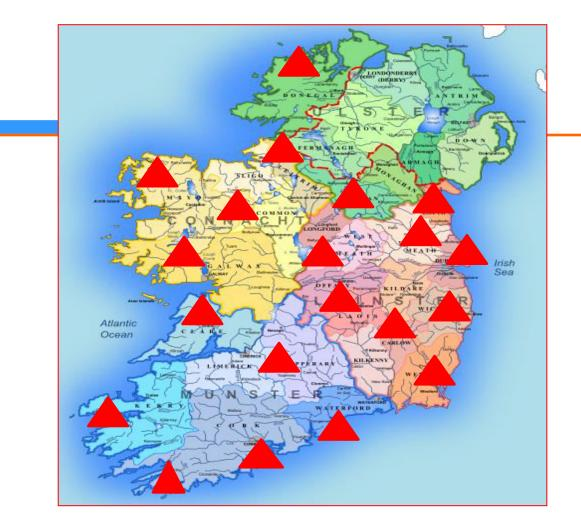


• 20 Operational Units Nationally











Craft in Service with Wicklow Civil Defence

- Wicklow Civil Defence Operates a Matrice 210 with dual Gimble capability (1 x 30 Optical Zoom Camera, 1 x Thermal Imaging Camera)
- Only 2 of these are in Ireland within Civil Defence, the other is operated by Galway Civil Defence
- All weather craft








Pilots

- Wicklow Civil Defence has 3 Certified Drone Pilots qualified under the Irish Aviation Authority (IAA)
- Wicklow Drone Unit is not only used within the county but can be called on to assist and deploy nationally.







Types of Operations

• The Wicklow Civil Defence Drone unit is capable of supporting not only Civil Defence activities but can be utilized by the following agencies

An Garda Siochana

- Search for Missing Persons
- **Fire Service**
 - Thermal mapping of fire grounds
 - Forest Fire Situational Awareness

Local Authority

• Site Surveys, area reports after severe weather events/flooding

Coast Guard

• Assist in missing persons offshore





Operations completed 2020

August 2020

- At approximately 1840hrs a member of the public requested Civil Defence assistance through Garda to use drone to find a horse that was believed to have fallen into an inaccessible area.
- Vertical access systems were set up by Coast Guard rescue team, drone team using thermal imaging was used to direct vet and rope access team to injured horse.









Operations completed 2020

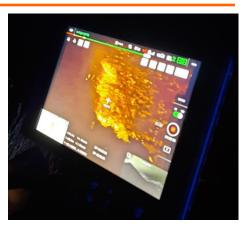
September 2020

 22nd September Drone Unit assisted units from Wicklow Fire Service at a Gorse Fire located at Sugar Loaf Mountain. Drone was used to provide thermal imagining of the fire ground and crews to the on scene Station Officer.









GDPR

 In relation to GDPR there is one dominant policy and that is "Do not press the record button" unless you require the imagery.



Future Technology Plans

- Wicklow Civil Defence is in the process of increasing its Technical Search capabilities with the acquisition of the Sonar E.M.I.L.Y Platform
- Will be the only one operated in Ireland







What is E.M.I.L.Y

- The Sonar E.M.I.L.Y provides high resolution bottom imagery for locating drowning victims, submerged vehicles and sunken boats
- Can be used manually or autonomously
- Due to its size is rapidly deployable and be operated by 1 person
- Can be used by An Garda Siochana to locate submerged evidence







Questions?

